

DEPARTMENT OF PARKS AND RECREATION OFFICE OF HISTORIC PRESERVATION

Armando Quintero, Director

024-23M

CLERK OF THE BOARD

SEP 2 7 2023

BOARD OF SUPERVISORS COUNTY OF SANTA CRUZ

1725 23rd Street, Suite 100, Sacramento, CA 95816-7100 Telephone: (916) 445-7000 FAX: (916) 445-7053 calshpo.ohp@parks.ca.gov www.ohp.parks.ca.gov

Julianne Polanco, State Historic Preservation Officer

September 15, 2023

Santa Cruz County Board of Supervisors Clerk of the Board 701 Ocean Street, Room 500 Santa Cruz, CA 95060

RE: California Point of Historical Interest Nomination of Lower Sky Meadow Residential Area Historic District Request for Removal

Dear Board of Supervisors:

The State Historical Resources Commission (Commission) is scheduled to take action on this nomination at its next regular quarterly meeting. (Details regarding the meeting are on the enclosed notice.) At the meeting, any interested party, government entity, or member of the public may address the Commission regarding the nomination prior to the Commission taking action on the nomination. Any interested party, government entity, or member of the public may also submit to the Commission written comments regarding the nomination. Comments should be submitted to California State Parks, Attn: Office of Historic Preservation, Julianne Polanco, State Historic Preservation Officer, Post Office Box 942896, Sacramento, California 92496-0001. So that the Commission may have adequate time to consider such comments, it is requested, but not required, that such comments be submitted to the State Historic Preservation Officer 15 days before the meeting.

California Points of Historical Interest (Points) are properties of local interest recognized for their historical significance. The criteria governing the historical designation of a property is that the property must be the first, last, only, or most significant of its kind in a local geographical area. If the property has lost its historic integrity it can be listed as a site. Points designated after December 1997 and recommended by the Commission are also listed in the California Register of Historical Resources. Resources listed in or eligible for listing in the California Register must be given consideration in the California Environmental Quality Act ("CEQA") review process.

If you have questions, please contact the Registration Unit at (916) 445-7008.

Sincerely,

Julianne Polanco State Historic Preservation Officer THIS NOTICE HAS BEEN POSTED AT THE CLERK OF THE BOARD OF SUPERVISORS OFFICE FOR A

RIOD COMMENCING __ 10/16

AND ENDING 11/15 20

Enclosures: Meeting Notice and Nomination

Point 60 Day Notification Gov Final.doc



DEPARTMENT OF PARKS AND RECREATION OFFICE OF HISTORIC PRESERVATION

Armando Quintero, Director

Julianne Polanco, State Historic Preservation Officer
1725 23rd Street, Suite 100, Sacramento, CA 95816-7100
Telephone: (916) 445-7000 FAX: (916) 445-7053
calshpo.ohp@parks.ca.gov www.ohp.parks.ca.gov

September 15, 2023

Santa Cruz County Board of Supervisors Clerk of the Board 701 Ocean Street, Room 500 Santa Cruz. CA 95060

RE: California Point of Historical Interest Nomination of Site of Lower Sky Meadow Residential Area

Dear Board of Supervisors:

The State Historical Resources Commission (Commission) is scheduled to take action on this nomination at its next regular quarterly meeting. (Details regarding the meeting are on the enclosed notice.) At the meeting, any interested party, government entity, or member of the public may address the Commission regarding the nomination prior to the Commission taking action on the nomination. Any interested party, government entity, or member of the public may also submit to the Commission written comments regarding the nomination. Comments should be submitted to California State Parks, Attn: Office of Historic Preservation, Julianne Polanco, State Historic Preservation Officer, Post Office Box 942896, Sacramento, California 92496-0001. So that the Commission may have adequate time to consider such comments, it is requested, but not required, that such comments be submitted to the State Historic Preservation Officer 15 days before the meeting.

California Points of Historical Interest (Points) are properties of local interest recognized for their historical significance. The criteria governing the historical designation of a property is that the property must be the first, last, only, or most significant of its kind in a local geographical area. If the property has lost its historic integrity it can be listed as a site. Points designated after December 1997 and recommended by the Commission are also listed in the California Register of Historical Resources. Resources listed in or eligible for listing in the California Register must be given consideration in the California Environmental Quality Act ("CEQA") review process.

If you have questions, please contact the Registration Unit at (916) 445-7008.

Sincerely,

Julianne Polanco

State Historic Preservation Officer

State of California – The Resources Agency DEPARTMENT OF PARKS AND RECREATION OFFICE OF HISTORIC PRESERVATION

APPLICATION FOR REGISTRATION

CALIFORNIA HISTORICAL LANDMARK (Results in Automatic listing in the California Register) CALIFORNIA POINT OF HISTORICAL INTEREST					
NAME OF HISTORIC PROPERTY					
Site of Lower Sky Meadow Residential Area					
ADDRESS					
Sky Meadow Lane, Big Basin State Historic Parl	<				
CITY/STATE/ZIP CODE					
Boulder Creek / California / 95006					
COUNTY	ASSESSOR'S PARCEL NO.				
Santa Cruz	N/A				
NAME OF OWNER OF HISTORIC PROPERTY					
California State Parks					
ADDRESS	en e				
715 P Street					
CITY/STATE/ZIP CODE					
Sacramento, CA 95814					
NAME OF APPLICANT APPLICANT TELEPHO					
Kathleen Kennedy [Kathleen.Kennedy@parks.ca.gov]		916-952-2579			
ADDRESS		Lac - 10 - 10 - 10 - 10 - 10 - 10 - 10 - 1			
Cultural Resources Division, 715 P Street					
CITY/STATE/ZIP CODE					
Sacramento, CA 95814					
RECOMMENDED BY CHAIR, STATE HISTORICAL RESOURCES COMMISSION		DATE			
APPROVED BY DIRECTOR, CALIFORNIA DEPARTMENT OF PARKS AND RECREATION		DATE			
DESIGNATION NO.					

State of California — The Resources Agency DEPARTMENT OF PARKS AND RECREATION

PRIMARY RECORD

Primary # HRI # Trinomial NRHP Status Code

Other Listings Review Code

Reviewer

Date

Page 1 of 18

*Resource Name or #: Site of Lower Sky Meadow Residential Area
DRAFT

P1. Other Identifier:

*P2. Location:

Not for Publication
Unrestricted *a. County: Santa Cruz and (P2b and P2c or P2d. Attach a Location Map as necessary.)

*b. USGS 7.5' Quad: Big Basin, CA

Date: 1997 T9S; R 3W; SW1/4 of NW1/4 of Sec 4; Mount Diablo B.M.

c. Address: Sky Meadow Lane

City: Boulder Creek

Zip: 95006

d. UTM: Zone: 10; 570450 mE/4115368 mN (G.P.S.)

e. Other Locational Data: Big Basin Redwoods State Park Elevation:

***P3a. Description:** (Describe resource and its major elements. Include design, materials, condition, alterations, size, setting, and boundaries)

Located in the only naturally open and sunny area in the dense redwood forest park, the National Register-listed district contained seven single-story, wood frame standard plan houses and three shared garages in the Minimal Traditional style of architecture. After the 2020 CZU Lighting Complex Fire destroyed most of the district in Big Basin Redwoods State Park, one building (Residence 10) and one structure (the tree-lined Lower Sky Meadow Lane) remained. Most of the foundations, retaining walls, and walkways of the other buildings were removed as part of the fire cleanup. A request for removal from the National Register of Historic Places is under review, with this Point of Historical Interest nomination intended to capture the history and significance associated with development in Big Basin Redwoods State Park and in California State Parks.

*P3b. Resource Attributes: (List attributes and codes)

*P4. Resources Present: □Building □Structure □Object □Site → District □Element of District □Other (Isolates, etc.)



P5b. Description of Photo: (View, date, accession #) Lower Sky Meadow, Residence 10, facing south

*P6. Date Constructed/Age and Sources:

Historic

□ Prehistoric □ Both 1941-1949, State Park records

*P7. Owner and Address:
California State Parks
PO Box 942896
Sacramento CA 94296

*P8. Recorded by: (Name, affiliation, and address)

Michael Grone, CSP

Julia Hartman, California CSP

*P9. Date Recorded: 8/31/23 *P10. Survey Type: (Describe)

Intense

*P11. Report Citation: (Cite survey report and other sources, or enter "none.") None.

*Attachments: □NONE ♦ Location Map ♦ Sketch Map ♦ Continuation Sheet □Building, Structure, and Object Record ♦ Archaeological Site Record □District Record □Linear Feature Record □Milling Station Record □Rock Art Record □Artifact Record ♦ Photograph Record □ Other (List):

DPR 523A (1/95) *Required information

State of California — Natural Resources Agency
DEPARTMENT OF PARKS AND RECREATION
ARCHAEOLOGICAL SITE RECORD

Primary # Trinomial

Page 2 of 18

*Resource Name or #: Site of Lower Sky Meadow Residential Area

*A1. Dimensions: a. Length: 160 m. □ b. Width: 60 m. Method of Measurement: □ Paced ♦ Taped ♦ Visual estimate □ Other: District boundaries estimated, each individual resource taped
Method of Determination (Check any that apply.): ☐ Artifacts ◆ Features ◆ Soil ☐ Vegetation ☐ Topography ☐ Cut bank ☐ Animal burrow ☐ Excavation ☐ Property boundary ☐ Other (Explain): Reliability of Determination: ◆ High ☐ Medium ☐ Low Explain:
Limitations (Check any that apply): ☐ Restricted access ☐ Paved/built over ☐ Site limits incompletely defined Disturbances ☐ Vegetation • Other (Explain): Structures burned and removed
A2. Depth: ♦ None ☐ Unknown Method of Determination:
*A3. Human Remains: ☐ Present ◆ Absent ☐ Possible ☐ Unknown (Explain):
*A4. Features (Number, briefly describe, indicate size, list associated cultural constituents, and show location of each feature on sketch map.):
Of the original buildings, only Residence 10 remains extant. Walkways for Residences 14,15, and 16, and concrete retaining walls between Residences 7 and 8, between 8 and 9, and east of 9 remain (see attached photos and Sketch Map). There are depressions for Residences 7, 8, 9, 14, 15, and 16, as well as for garages 7, 8-10, and 14-16 with the following dimensions:
Residence 7: 11.5m x 10m; Residence 8: 11.5m x 10m; Residence 9: 11.5m x 10m Residence 14: 13m x 8m; Residence 15: 13m x 10m; Residence 16: 14m x 6m Garage 7: 12m x 6m; Garage 8-10: 12m x 6m; Garage 14-16: 14m x 6m
*A5. Cultural Constituents (Describe and quantify artifacts, ecofacts, cultural residues, etc., not associated with features.):
All residues from the resources, excepting Residence 10 and the aforementioned walkways and retaining walls, have been removed.
*A6. Were Specimens Collected? ◆ No ☐ Yes (If yes, attach Artifact Record or catalog and identify where specimens are curated.)
*A7. Site Condition: ☐ Good ☐ Fair • Poor (Describe disturbances.): Most built environment resources burned during 2020 CZU fire and were subsequently removed.
*A8. Nearest Water (Type, distance, and direction.): Sempervirens Falls, 200 meters
*A9. Elevation: 1,246 feet
A10. Environmental Setting (Describe culturally relevant variables such as vegetation, fauna, soils, geology, landform, slope, aspect, exposure, etc.): Open level meadow edged by redwood forest.

A11. Historical Information:

California State Parks designed and constructed the neighborhood between 1941 and 1949 to provide staff housing within the park. Lower Sky Meadow was the first residential complex built in a California state park between 1941 and 1955, an era when the construction of employee housing in California State Parks became a priority and standardized plans were utilized in the parks for the first time. Lower Sky Meadow Residential Area was the largest and most intact example of a California State Parks housing development built during this period. The residences were occupied continuously by staff from completion of construction until the 2020 fire. Residence 10 remains vacant, disconnected from water and power.

State of California — Natural Resources Agency
DEPARTMENT OF PARKS AND RECREATION
ARCHAEOLOGICAL SITE RECORD

Primary #
Trinomial

Page 3 of 18

*Resource Name or #: Site of Lower Sky Meadow Residential Area

Registration Status

Lower Sky Meadow Residential Area Historic District (NRHP #14000662) was listed on the National Register of Historic Places in 2014 at the state level of significance under Criterion A for its association with development in Big Basin Redwoods State Park and in California State Parks. The tree-lined Lower Sky Meadow Lane and Residence 10 are all that remain of the historic district. These limited resources do not convey the historic neighborhood that was, or its association with the development of Big Basin Redwoods State Park or the California State Parks system for which it was listed under Criterion A. The district no longer possesses the standardized minimal traditional character defining features that made it eligible for listing under Criterion C.

*A12.	Age: Prehistoric	☐ Protohistoric	□ 1542-1769	□ 1769-1848	□ 1848-1880	□ 1880-1914
1914	1-1945 + Post 1945	☐ Undetermined				

Describe position in regional prehistoric chronology or factual historic dates if known:

Constructed in two phases from 1941 to 1949.

A13. Interpretations (Discuss data potential, function[s], ethnic affiliation, and other interpretations):

While Residence 10 retains integrity of location, design, materials and craftmanship, without the other residences and garages, it cannot by itself convey the sense of a staff community, standard plan design, and its connection to the overall development and management of the state park. Originally listed as a historic district on the National Register, the subsequent Point of Historical Interest is categorized as a site.

- A14. Remarks: None
- A15. References (Documents, informants, maps, and other references):

Christy Avery, Lower Sky Meadow Residential Area Historic District National Register Nomination, Santa Cruz County, California. 2010, revised 2014.

A16. Photographs (List subjects, direction of view, and accession numbers or attach a Photograph Record.):

See photo log and continuation sheets.

*A17. Form Prepared by: Michael Grone

Date: 09/10/2023

Affiliation and Address: Santa Cruz District of Parks and Recreation, Felton, CA 95018

*Required information

Page 4 of 18

*Resource Name or #: Site of Lower Sky Meadow Residential Area

Name of Property:

Site of Lower Sky Meadow Residential Area

City or Vicinity:

Boulder Creek

County:

Santa Cruz

State:

California

Photographer:

Michael Grone and Julia Hartman, using iPhone Pro Max

August 31, 2023

Date Photographed: Description of Photograph(s) and number, include description of view indicating camera direction:

1 of 23	Residence 10, facing south
2 of 23	Footprint of Residence 9, view north
3 of 23	Footprint of Residence 9, view south
4 of 23	Footprint of Residence 9, view southeast
5 of 23	Footprint of Garage 8-10, view south
6 of 23	Footprint of Garage 8-10, view northwest
7 of 23	Footprint of Residence 8, view north
8 of 23	Footprint of Residence 8, view south
9 of 23	Footprint of Residence 7, view south
10 of 23	Footprint of Residence 7, view north
11 of 23	Footprint of Garage 7, view south southwest
12 of 23	Footprint of Garage 7, view north northeast
13 of 23	Walkway for Residence 16, view north
14 of 23	Footprint of Residence 16, view north
15 of 23	Footprint of Residence 16, view south
16 of 23	Footprint of Garage 14-16, view north
17 of 23	Footprint of Garage 14-16, view southeast
18 of 23	Walkway for Residence 15, view north
19 of 23	Footprint of Residence 15, view north
20 of 23	Footprint of Residence 15, view south
21 of 23	Walkway for Residence 14, view north
22 of 23	Footprint for Residence 14, view north
23 of 23	Footprint for Residence 14, view south

State of California — The Resources Agency	1
DEPARTMENT OF PARKS AND RECREATION	N
LOCATION MAD	

Primary # HRI# Trinomial

Page 5 of 18

*Resource Name or #: Site of Lower Sky Meadow Residential Area

*Scale: 1"/25' *Date: 10/6/2011

*Map Name: Lower Sky Meadow Residential Area Historic District As included in National Register of Historic Places nomination

Sky Meadow Rd Garage for Residences 1446 Lower Sky Meadow National Register Historic District Lower Sky Meadow Resid Legend BIG BASIN REDWOODS SP GENERAL PLAN Historic Resources NOTES: Lower Sky Meadow Residence National Historic District

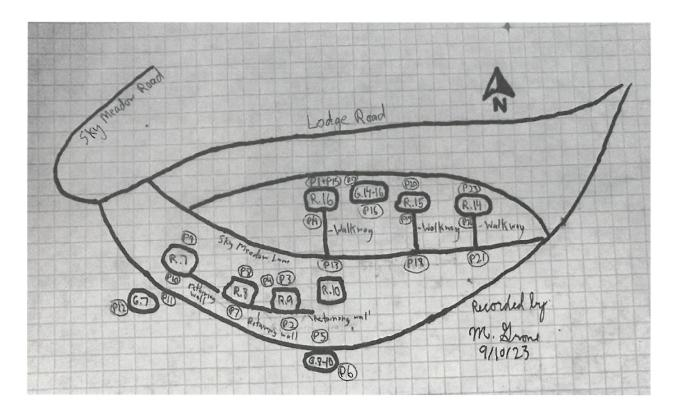
State of California — The Resources Agency DEPARTMENT OF PARKS AND RECREATION SKETCH MAP/PHOTO KEY

Primary # HRI# Trinomial

Page 6 of 18

*Resource Name or #: Site of Lower Sky Meadow Residential Area

*Drawn by: Michael Grone *Date of map: 09/10/2023



DPR K (9/2013)

*Required information

Page 7 of 18

Primary# HRI# Trinomial

Photo 1 Residence 10, facing south



Footprint of Residence 9, view north Photo 2



Page 8 of 18

Photo 3 Footprint of Residence 9, view south



Photo 4 Footprint of Residence 9, view southeast



Page 9 of 18

Primary# HRI# Trinomial

Photo 5 Footprint of Garage 8-10, view south



Photo 6 Footprint of Garage 8-10, view northwest



Primary# HRI# Trinomial

CONTINUATION SHEET

Page 10 of 18

Photo 7 Footprint of Residence 8, view north



Photo 8 Footprint of Residence 8, view south




Page 11 of 18

Photo 9 Footprint of Residence 7, view south



Photo 10 Footprint of Residence 7, view north



Primary# HRI# Trinomial

CONTINUATION SHEET

Page 12 of 18

Photo 11 Footprint of Garage 7, view south southwest



Photo 12 Footprint of Garage 7, view north northeast



Page 13 of 18

Photo 13 Walkway for Residence 16, view north



Photo 14 Footprint of Residence 16, view north



Page 14 of 18

Photo 15 Footprint of Residence 16, view south



Photo 16 Footprint of Garage 14-16, view north




Page 15 of 18

Photo 17 Footprint of Garage 14-16, view southeast



Photo 18 Walkway for Residence 15, view north



State of California - The Resources Agency DEPARTMENT OF PARKS AND RECREATION

CONTINUATION SHEET

Page 16 of 18

Primary# HRI # Trinomial

Photo 19 Footprint of Residence 15, view north



Photo 20 Footprint of Residence 15, view south



Page 17 of 18

Photo 21 Walkway for Residence 14, view north



Photo 22 Footprint for Residence 14, view north



State of California - The Resources Agency DEPARTMENT OF PARKS AND RECREATION

CONTINUATION SHEET

Page 18 of 18

Primary# HRI# Trinomial

Site of Lower Sky Meadow Residential Area

Photo 23 Footprint for Residence 14, view south



